DATE: March 5, 2019



BERLINER CUBE CLIMBER



COLUMBIA CASCADE CANTILEVERED TIRE SWING



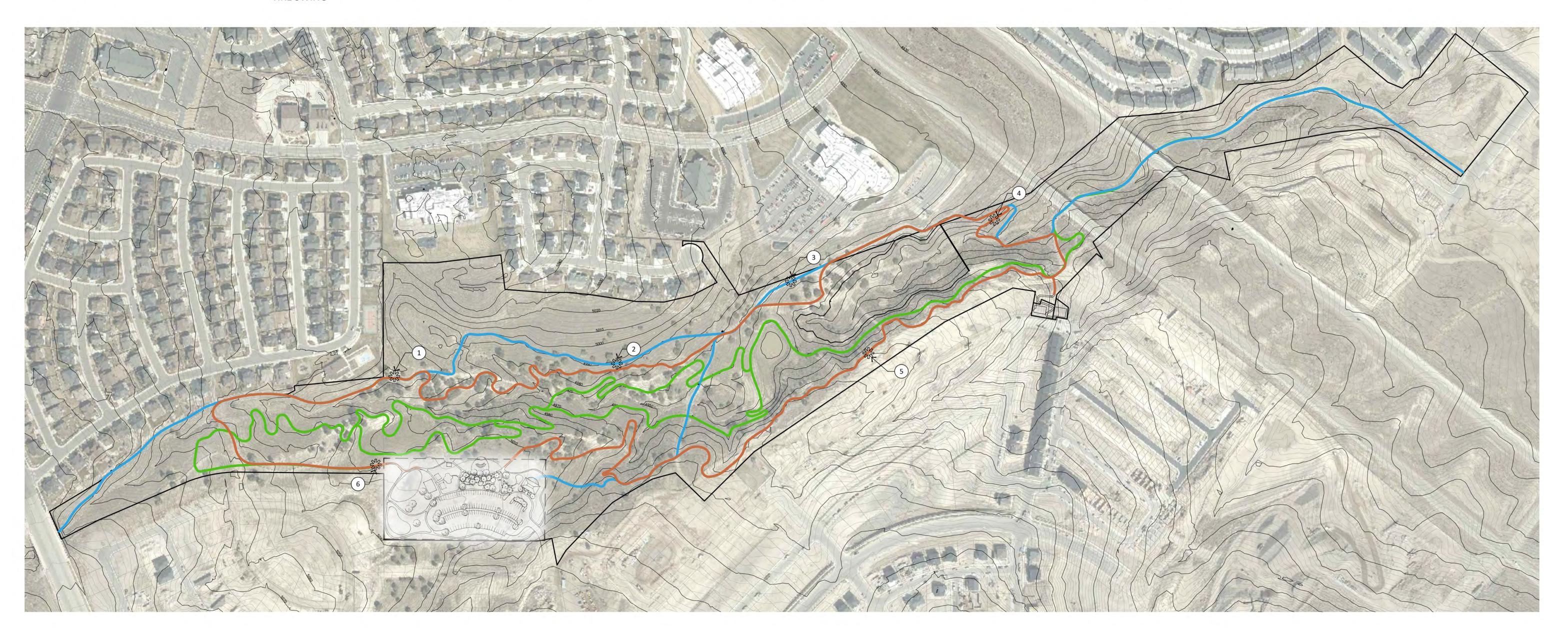
EARTHSCAPES BASKET SWING



EARTHSCAPES STACKED LOGS



EARTHSCAPES ZIP LINE





6

TRAILS LEGEND

SYMBOL

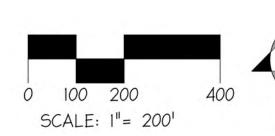
DESCRIPTION

CIRCUIT TRAINING TRAIL LOOP: 1.9 MILES

MOUNTAIN BIKE TRAIL: 2.2 MILES

PAVED MULTI-USE TRAIL: 1.7 MILES

PLAYGROUND NODES THROUGHOUT TRAIL NETWORK



Juniper Canyon Trails & Open Space

Herriman, UT

G.BROWN: DESIGNINC

SITE LANDSCAPE ARCHITECTS

610 East South Temple, Ste 50

Salt Lake City, Utah 84102

p. 801.575.6066 f. 801.575.6166


www.gbrowndesign.com



EARTHSCAPES STACKED LOG CLIMBER



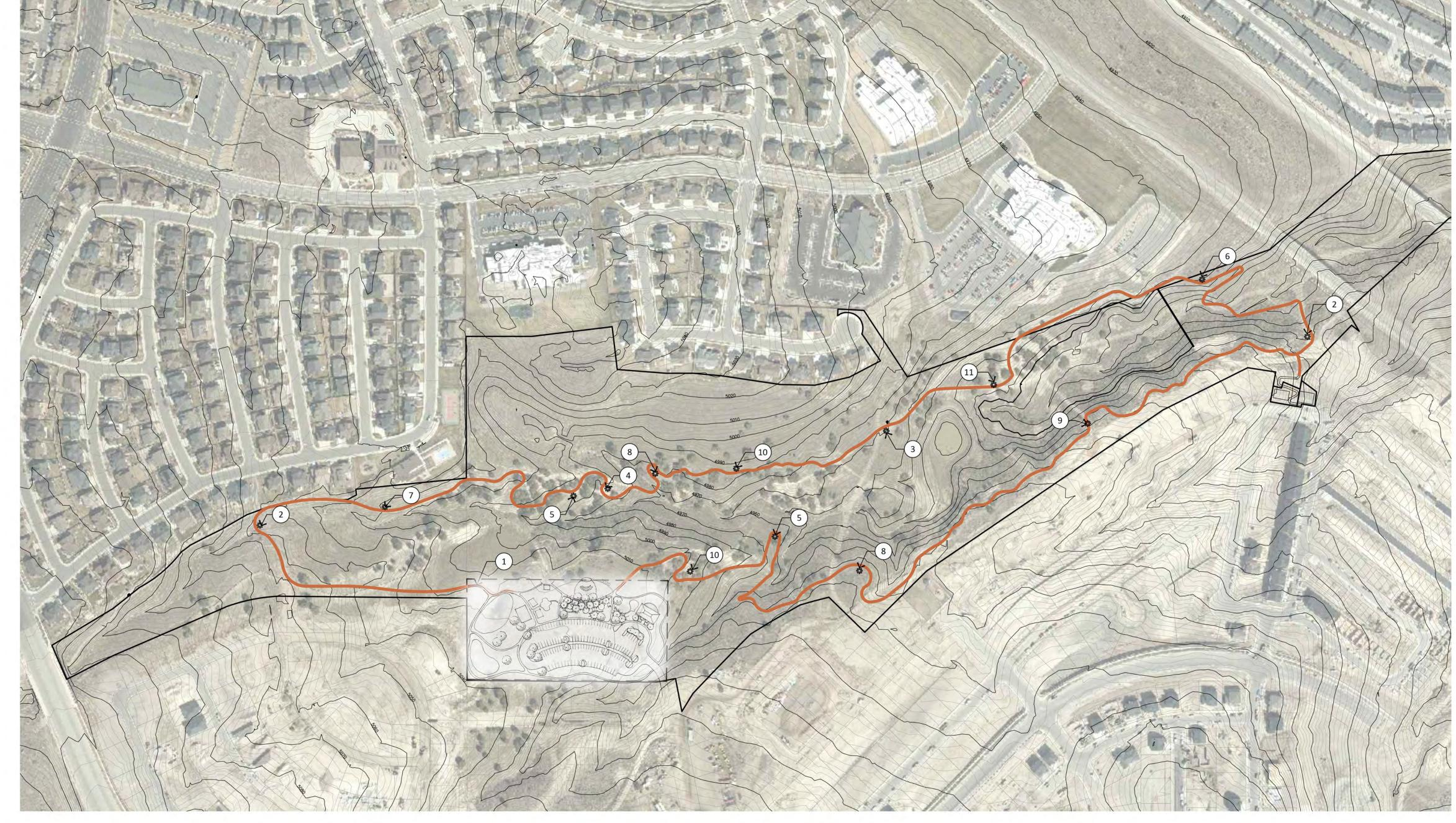




















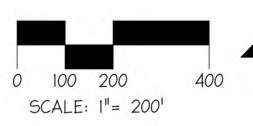


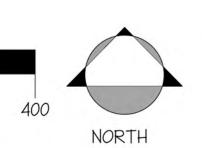
LEGEND

SYMBOL	DESCRIPTION
1	TRAIL HEAD AND CIRCUIT TRAIL START
2	LOG JUMP
3	FIT-TRIAL: OVERHEAD LADDER STATION
4	LOG BRIDGE
5	GYM RINGS
6	FIT-TRAIL: BAR JUMP STATION
7	FIT-TRAIL: PUSH UP STATION
8	FIT-TRIAL: BODY TUCK AND SIT AND REACH STATION
9	UP HILL CLIMBING NET
10	FIT-TRAIL: REVERSE PULL UP STATION
11	SCRAMBLE NET CLIMBING FRAME

Juniper Canyon Trails & Open Space








MOUNTAIN BIKE TRAIL IMAGES

DATE: March 5, 2019

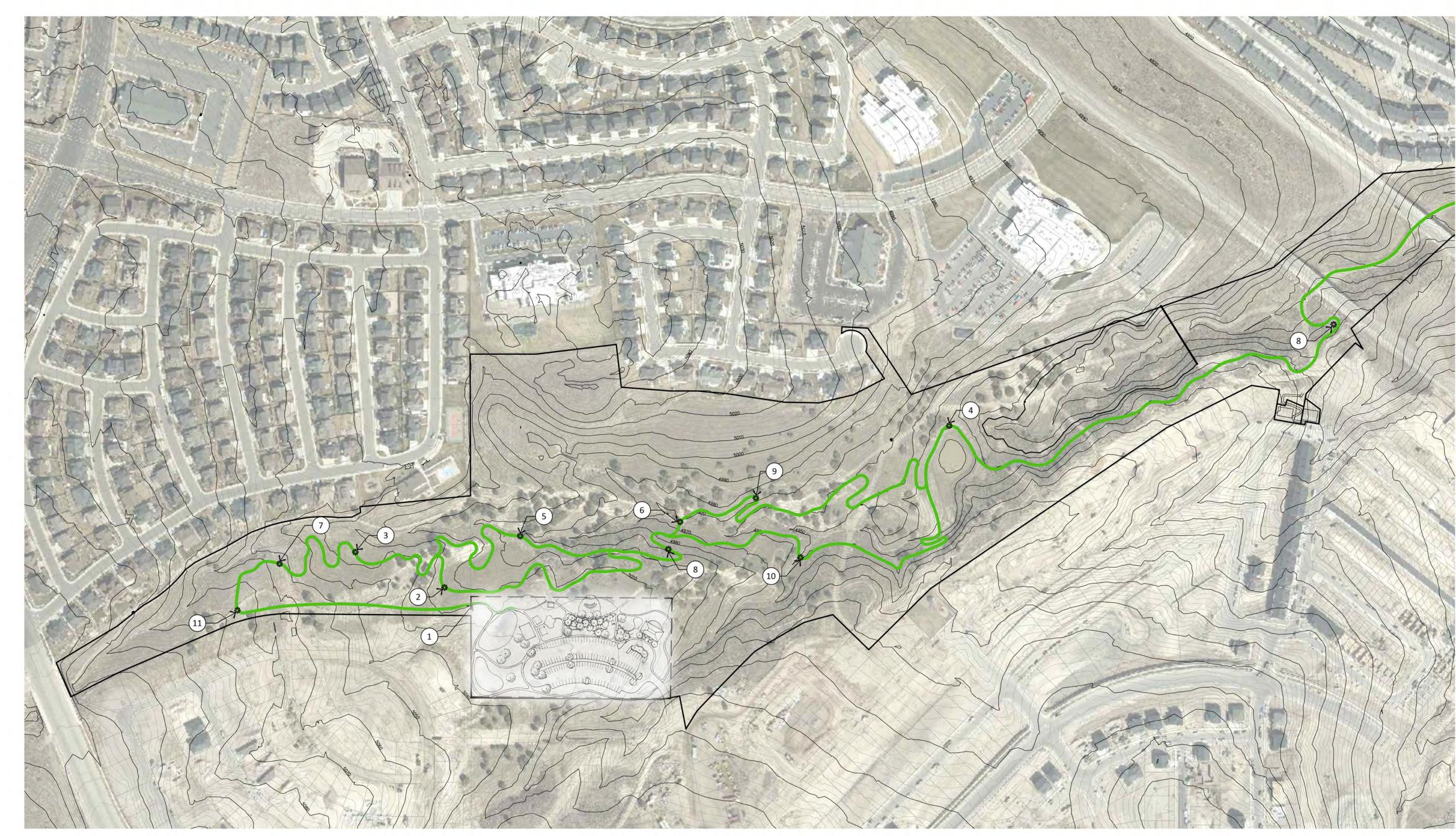












LEGEND

SYMBOL	DESCRIPTION
1	MOUNTAIN BIKE TRAIL START
2	TRAILS THROUGHOUT NATIVE UTAH LANDSCAPE
3	ART INSTALLATIONS THROUGHOUT TRAILS
4	NATURAL WOOD AND STONE OBSTACLES
5	USING BOULDERS AND STONE FOR BANKING
6	USE OF WOOD RAMPS THROUGHOUT TRAIL
7	TUNNELS AT PEDESTRIAN AND BIKE CROSS PATHS
8	SWITCH BACKS TO BE INTEGRATED THROUGH TRAILS
9	USE OF WOOD RAMPS FOR BANKING
10	WOOD BRIDGES TO CROSS STREAMS
11	STARTING JUMP FOR TRAIL











Juniper Canyon Trails & Open Space



